







Monarch Recovery Initiative: Gearing Up to Establish 15-Million Milkweed by 2030

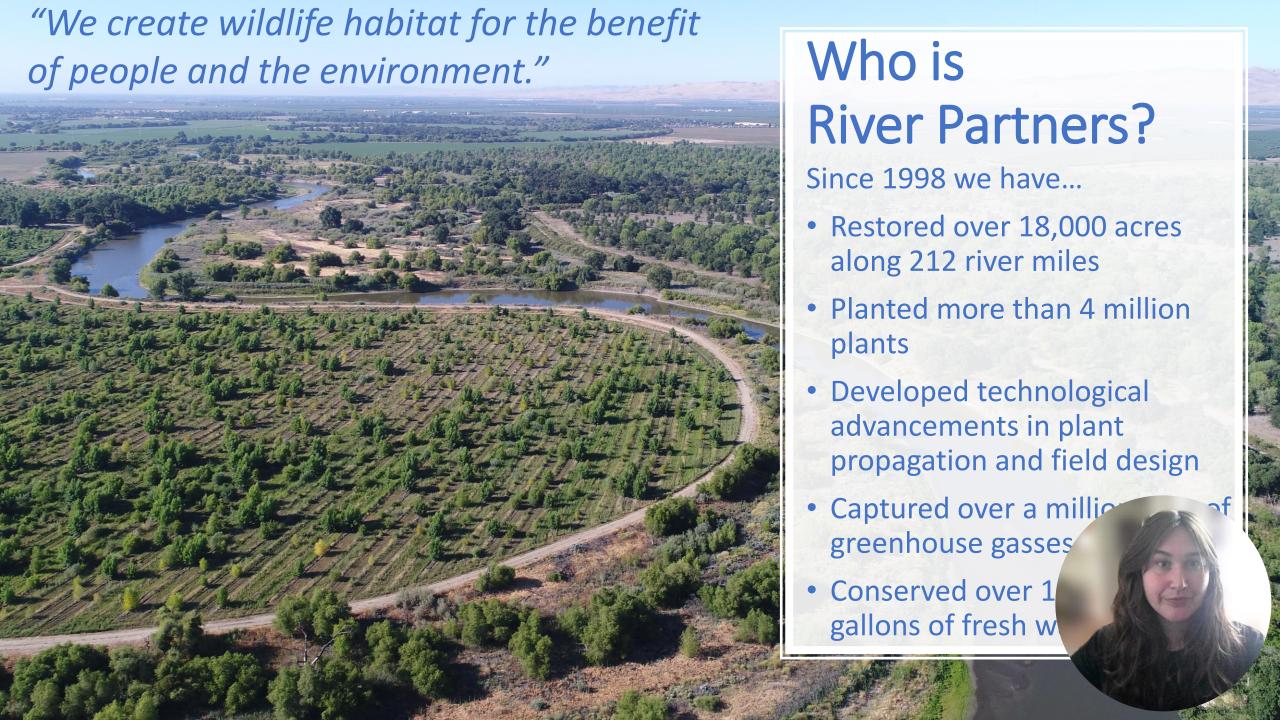
Presented by:

Halie Goeman

**Restoration Biologist** 

**River Partners** 





# Declining Populations & Potential Threats

- Western monarch overwintering in coastal California have declined
- Population growth and conversion of habitat
- Disease
- Climate Change
- Predation



#### Overview & Goals

With generous funding from the California Department of Fish and Wildlife the goal was to...

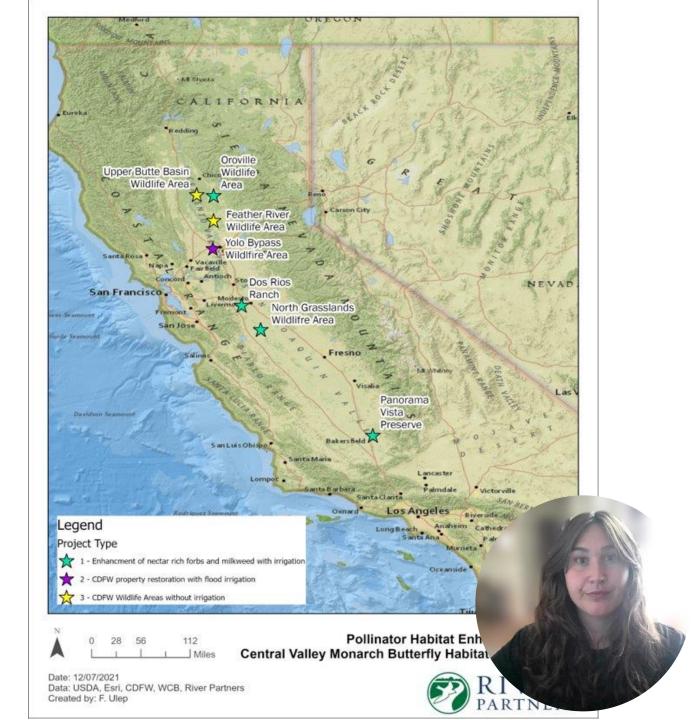
- Enhance over 600 acres statewide
- Easily repeatable experiment
- Study monarch egg deposition preferences
- Provide flowering resources from early spring to late fall
- Increase the diversity and abundance of pollinators on each site

Narrowleaf milkweed, Oroville Wildlife Area



## Site Types

- 1. Enhancement of existing restoration sites
- California Department of Fish and Wildlife (CDFW) property with flood irrigation
- 3. CDFW property without irrigation



## Plot Based Experimental Design Guidelines

#### Treatment

- Plot size
  - Small plots 50m x 10m
  - Large plots 100m x 100m
- Conditions
  - Distance from water
  - Vertical structure/shade


#### Planting

- Density of milkweed –
   2989 plants/hectare
- Pollinator Plant Seed mix

Showy milkweed rhizomes ready to be planted



milkweed plugs



#### Monitoring

- Xerces Society site visits
  - Monarch sampling
  - Pollinator sampling
- Plot based design sites relevés
- Non plot based design sites full census

Hollenbeck Canyon Wildlife Area, Rancho Jamul Project, San Diego



#### **Xerces Society**

#### **Monarch Sampling**

- Search all stems for monarchs
- Record number of eggs and caterpillars found (by instar)
- Record number of stems searched for each milkweed species (vegetative, fruiting, flowering stems)
- If more than 500 stems present, milkweed was sampled along six 25m transects



## Relevés & Census

- Techniques for vegetation surveys
- Plot-based design sites relevés (5 sites)
  - Followed the California Native Plant Society (CNPS) protocol
  - Size and number of relevé plots determined by size of pollinator plot
- Non-plot-based design full census (3 sites)



## Monarch Results

- 6 sites had monarchs
- 4 sites with monarch breeding


Total number of monarchs (eggs, larvae, or adults)

	2021		2022		2023
Site	# larvae	# eggs	# larvae	# adults	# adults
Hollenbeck Canyon WA	3	0	0	0	0
Panorama Vista Preserve	0	2	15	0	1
North Grasslands WA	0	0	0	0	0
Dos Rios Ranch	0	9	32	0	1
Yolo Bypass WA	0	0	0	0	
Feather River WA	0	0	0	0	
Upper Butte Basin WA	0	0	0	1	
Oroville WA	0	0	6	0	

### Challenges

- Exotic floral resources
- Drought
- Varying landscapes keeping the experiment consistent
- Land use/neighboring land use

Showy milkweed seed pod, Upper Butte Basin Wildlife Area



#### What Next?

- Develop projects in high priority zones
- Establishing 15-million milkweed across the state by 2030!

#### **Priority Action Zones in California for Recovering Western Monarchs** Early breeding zone: Protect and plant pesti-Priority #1 cide-free early season native milkweed and nectar plants. Central coast areas where monarchs overwinter: Protect and restore overwintering habitat and plant pesticide-free native nectar plants. Avoid planting milkweed within 5 miles of the coast. Priority #2 South coast areas where monarchs overwinter: Protect and restore overwintering habitat and plant pesticide-free native nectar plants. Avoid planting milkweed within 1 mile of the coast. North coast areas where monarchs do not **overwinter:** Plant pesticide-free native nectar plants. Summer breeding zone: Identify and protect existing native milkweed and nectar pl pesticide-free native milkweed County boundaries.

A big thank you to our partners and funders!

www.riverpartners.org
hgoeman@riverpartners.org
https://www.youtube.com/
watch?v=w qjYp jxSg







PANORAMA

WATER RESOURCES







Earth Discovery Institute





