

PAST, PRESENT, AND FUTURE: SALTCEDAR (*TAMARIX* SPP.) AND BIOLOGICAL CONTROL IN CALIFORNIA

Nicole Norelli - Coordinator

RIVRLab (Riparian Invasion Research Laboratory)

Tom Dudley – UC Santa Barbara, Marine Science Institute - RIVRLab Adam Lambert – UC Santa Barbara, Marine Science Institute - RIVRLab



Marine Science Institute - University of California Santa Barbara, CA 93106-6150 http://rivrlab.msi.ucsb.edu/

Tamarisk or Saltcedar (Tamarix spp.)

Tamarix ramosissima/chinensis

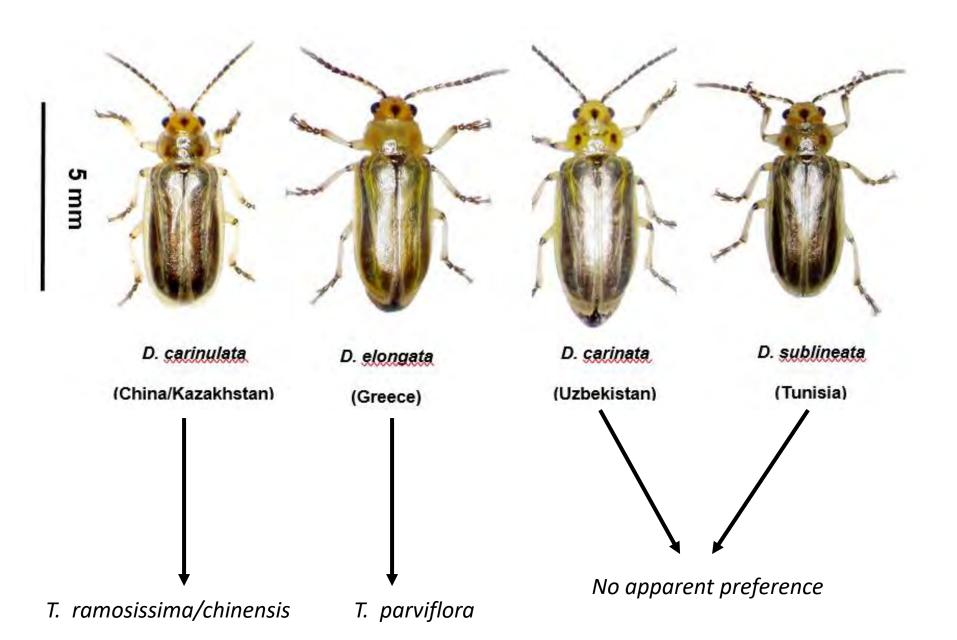


Tamarix parviflora



Tamarisk Impacts in California





Managing BioControl Conflicts Southwestern Willow Flycatcher (SWFL)

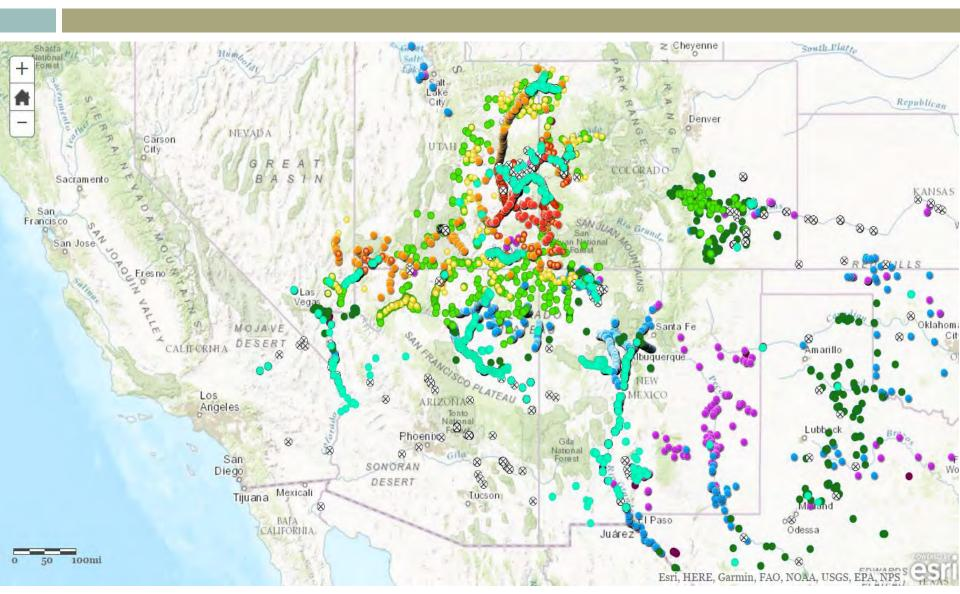
Listed as Endangered in 1995

Due to loss of native habitat, SWFL displayed limited nesting in tamarisk and defoliation of the trees can potentially expose sensitive nests.

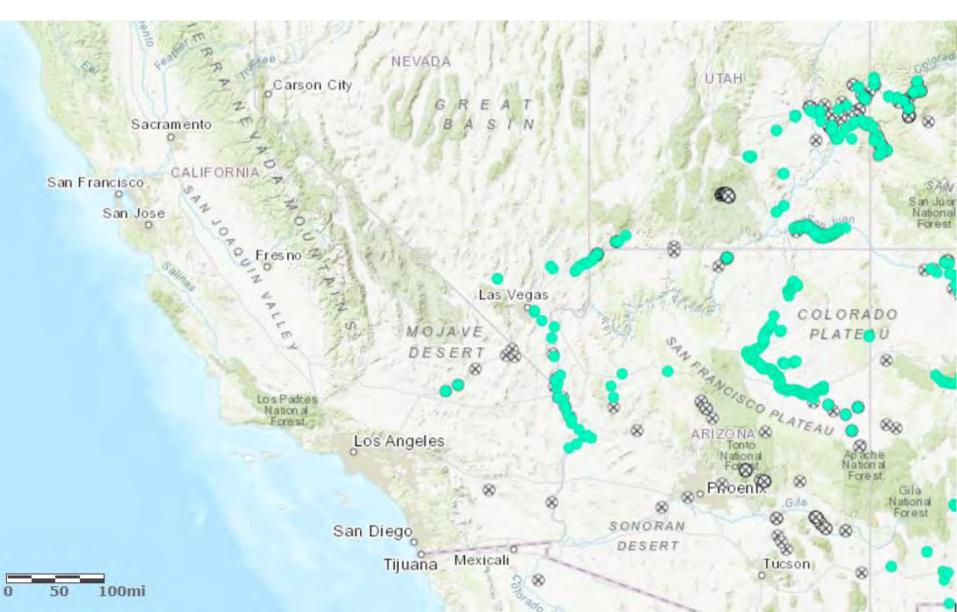
2009 – Release in Utah overlaps with SWFL territory. Complete halt of biocontrol program



Tamarisk Beetle Expansion



Tamarisk Biocontrol in California



California Alliance for Tamarisk Biocontrol

- Public Education and Resources
- Beetle releases



• Monitor natural movements of Diorhabda spp. and ecosystem response



2016-2017 Project Timeline

Stony Creek

- Build Alliance network
- Develop informational materials (online and print)
- Communicate with stakeholders to build regional support
- Assist NEPA documentation for Federal lands
- Identify tamarisk sites in California and conduct field surveys
- Create statewide monitoring protocol
- Participate in implementation releases in appropriate locations



- Pre-existing stigma against biocontrol programs
- High populations of Leafhoppers (Opsius stactogalus)
- Invertebrate predat
- Poorly executed IPM







Biocontrol Sites

2017 Sites Camp Cady – Monitoring Only Afton Canyon – Monitoring Only Wind Wolves Preserve Tejon Ranch – Comanche Creek and Tejon Creek Butte Co. - Mud Creek at Richardson Springs



2018 Sites

Stony Creek

Putah Creek

San Diego Co. – Otay Reservoir, El Capitan Reservoir, Marron Valley

Santa Clara River – pending approval from local stakeholders. The RIVRlab will be conducting research grade monitoring on this site.

San Gabriel River – pending stakeholder and regulatory agency approval.

Hansen Dam Basin - pending stakeholder and regulatory agency approval.

Future:

- Review and make available data from 2017 sites
- Update monitoring protocol
- Identify 2018 sites and begin preparation
- Continue updating informational materials and providing public talks, workshops, and resources to interested stakeholders

The initial grant project will conclude in Spring 2019 but the Alliance will work to develop and build financial support for program continuation beyond project period

Camp Cady