



California Regional Wat

er Quality Control Board

## CALTRANS – DISTRICT 11 BIOLOGICAL MITIGATION SITES SAN DIEGO & IMPERIAL COUNTIES

#### **TOTAL NUMBER OF SITES - 51**

**TOTAL ACREAGE - 5,281** 

**TOTAL COST - \$125,952,720** 




Pilgrim Creek Mitigation Bank Year 6

Existing Condition – fallow agricultural field with fennel and mustard

121 acres of:

Willow Riparian Woodland, Coastal Sage Scrub, Native Grassland, Oak-Sycamore Woodland, Least Bell's Vireo, California Gnatcatcher, San Diego Ambrosia



#### Pilgrim Creek Mitigation Bank



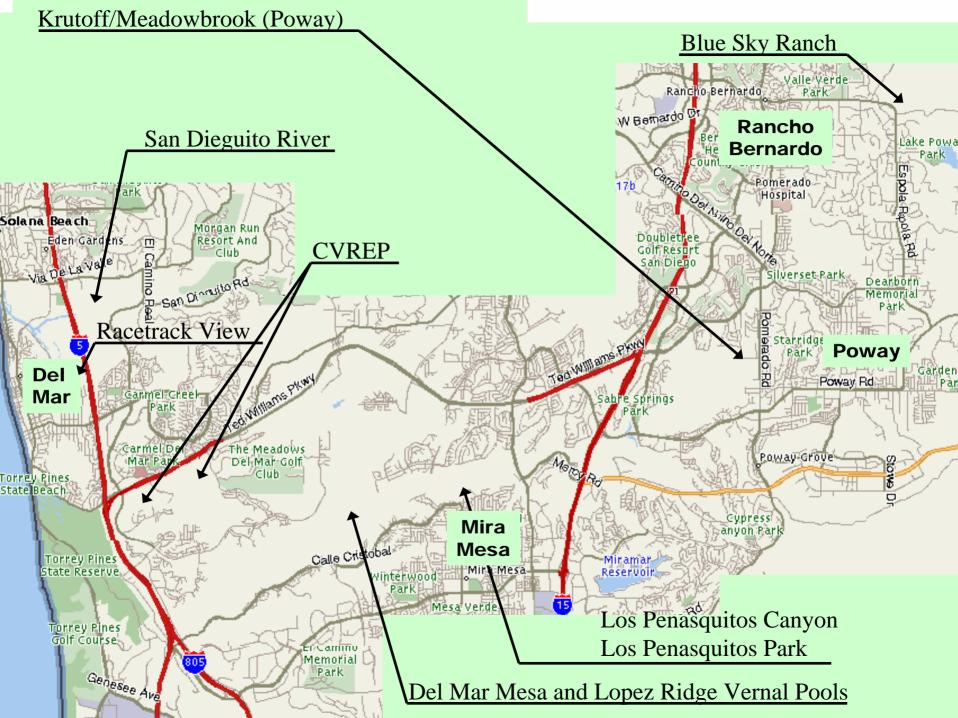
San Luis Rey (Marrron)











#### Del Mar Mesa & Lopez Ridge Vernal Pools – 90 areas










SR-56 – Carmel Valley Restoration and Enhancement Project (CEVREP)

> 104 acres of: Willow Riparian Woodland, Freshwater Marsh



SR-56 – Carmel Valley Restoration and Enhancement Project (CEVREP)







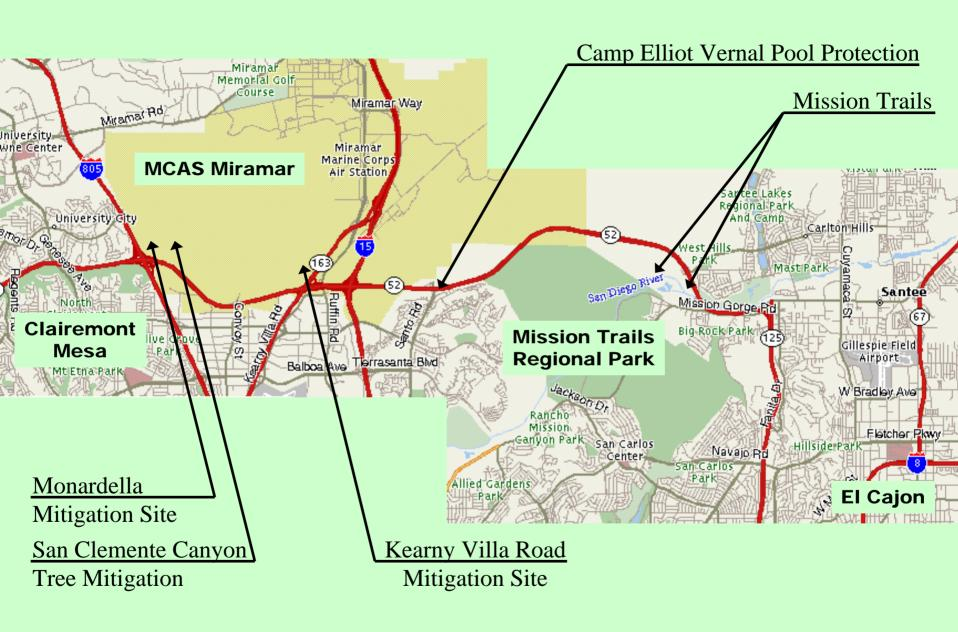


Racetrack View – San Dieguito Lagoon



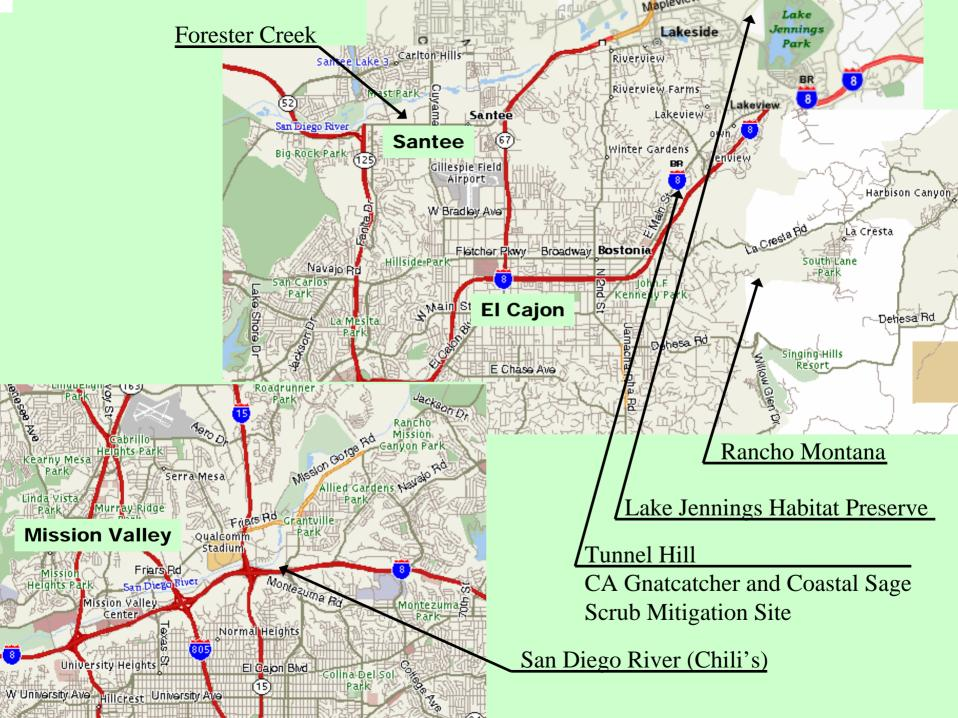
#### Racetrack View – San Dieguito Lagoon







Mission Trails Regional Park



#### Lake Jennings









Lake Jennings









#### Forester Creek















Bonita Meadows



# SD-5, PM 8.3/R10.0 04962402-11 9/21/04 SAN DIEGO BAY RESTORATION

#### I-5/SR-54 Sweetwater Marsh







Bonita Wetland







#### San Ysidro Mountains







## San Ysidro Mountains







Johnson Canyon/SR125 South – Vernal Pool & Quino Checkerspot Butterfly Preserve









Johnson Canyon/SR125 South – Vernal Pool & Quino Checkerspot Butterfly Preserve









Johnson Canyon/SR125 South - Vernal Pool & Quino Checkerspot Butterfly Preserve












Dennery Canyon West





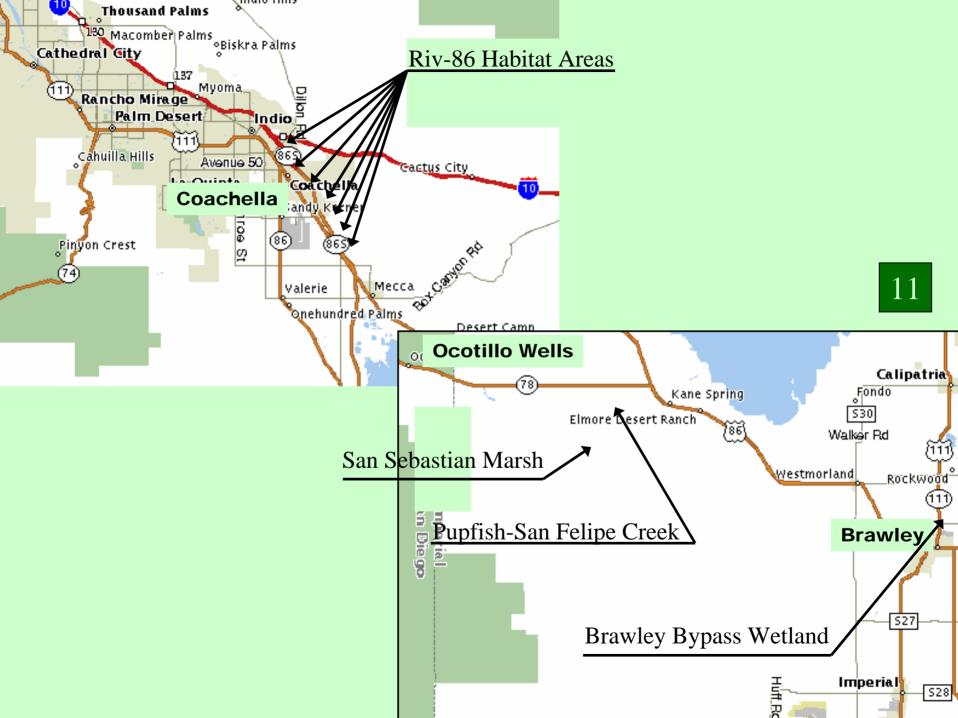
Dennery Canyon West











#### Riverside SR-86









#### **Transferred Mitigation Properties**

California Department of Fish and Game			U.S. Fish and Wildlife Service	
<u>SITE</u>		<u>ACRES</u>	<u>SITE</u>	<u>ACRES</u>
1. Krutoff		150	1. Tijuana Estuary	1.25 ac.
2. Carlsbad Highlands		83	Endo	wment \$0
3. Bonsall, SLR		11		
4. Rancho Montana		120	San Dieguito River Park J	<b>PA</b>
5. Pilgrim Creek Mit. Bk		120	1. Bernardo Mountain	81 ac.
6. San Diego River		33	Endowment	\$202,345
7. Blue Sky Ranch		50		
8. Lake Hodges		12		
9. Rutherford Ranch		39		
10. Vernal Pool DM/Lop		<u>90</u>		
	Total	708 ac.		
<b>Endowment \$4,800,000</b>				

#### TOTALS to DATE

ACREAGE 5,282

COST \$125,952,750

### TRANSNET ENVIRONMENTAL MITIGAITON PROGRAM

ACREAGE ?????

COST **\$850,000,000** 

#### TransNet Sales Tax Extension

#### **ENVIRONMENTAL MITIGAITON PROGRAM**

Major Highway Transit Project Mitigation	\$ 450,000,000	
Local Project Mitigation	\$200,000,000	
Total Direct Mitigation	\$650,000,000	
Economic Benefit	\$ 200,000,000	
Total Environmental Mitigation Program	\$ 850,000,000	

