Invasive and special status plant early detection and management, following Yosemite's wildfires: Strategies for the landscape level





David Campbell Biologist

Vegetation and Ecological Restoration

Yosemite National Park







#### • Below 6,500 feet, much of the park should burn every 1-35 years





- Below 6,500 feet, much of the park should burn every 1-35 years
- An average of 16,000 acres of the park should burn every year, currently our average is about 11,000 acres/year. Without the Rim Fire, the average drops to 7,000 acres/year





- Below 6,500 feet, much of the park should burn every 1-35 years
- An average of 16,000 acres of the park should burn every year, currently our average is about 11,000 acres/year. Without the Rim Fire, the average drops to 7,000 acres/year
- Fire has the potential to: support meadow health, improve visitor experience, protect us from catastrophic high intensity fire, and promote biodiversity









#### • Many conifers can resist fire with their thick bark





- Many conifers can resist fire with their thick bark
- Many oaks and shrubs can resprout even if most of the above ground biomass burns away



- Many conifers can resist fire with their thick bark
- Many oaks and shrubs can resprout even if most of the above ground biomass burns away
- Fire followers, respond to fire...









 Typically annual species that respond to environmental cues from fire, such as smoke, heat, and nutrients, to trigger their germination and growth





- Typically annual species that respond to environmental cues from fire, such as smoke, heat, and nutrients, to trigger their germination and growth
- Their populations rapidly expand and rejuvenate the seed bank before eventually subsiding to later successional species





- Typically annual species that respond to environmental cues from fire, such as smoke, heat, and nutrients, to trigger their germination and growth
- Their populations rapidly expand and rejuvenate the seed bank before eventually subsiding to later successional species
- Some are rare endemics with a limited distribution in space and time

# Fire and Fire Fighting Operations can Facilitate the Introduction and Spread of

### Invasive Species





 Fire provides resources like sunlight, water, nutrients, and mineral soil

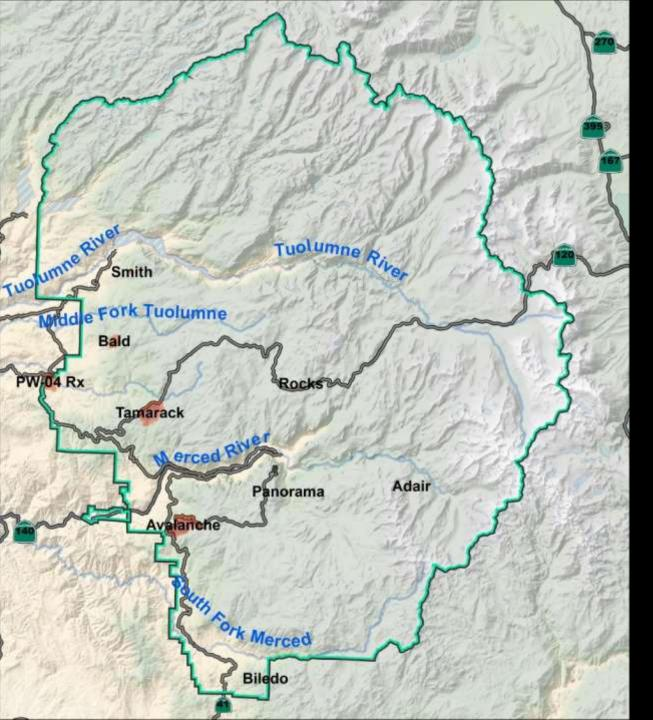




- Fire provides resources like sunlight, water, nutrients, and mineral soil
- Fire fighting operations disturb soil, creating the preferred habitat for invasives

# **Fire and Fire Fighting Operations can** Facilitate the Introduction and Spread of **Invasive Species**

- Fire provides resources like sunlight, water, nutrients, and mineral soil
- Fire fighting operations disturb soil, creating the preferred habitat for invasives
- Fire crews and their equipment act as vectors for invasive plants

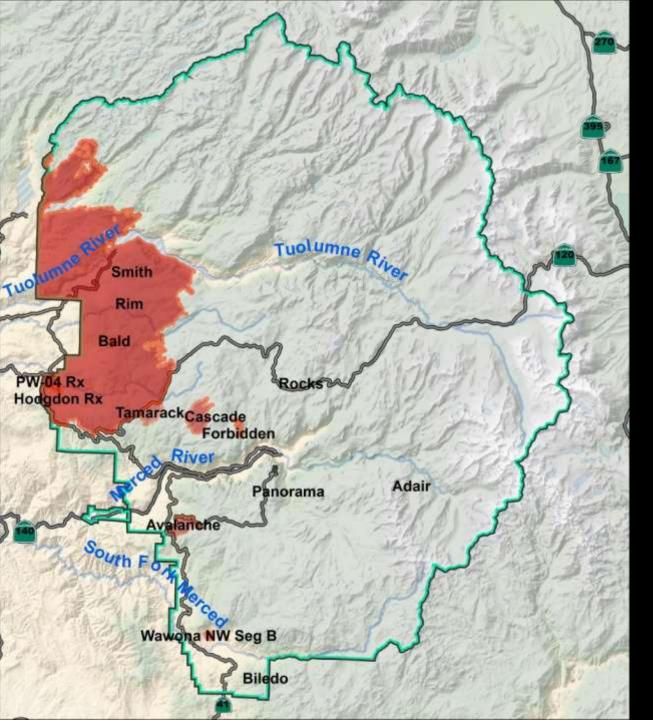




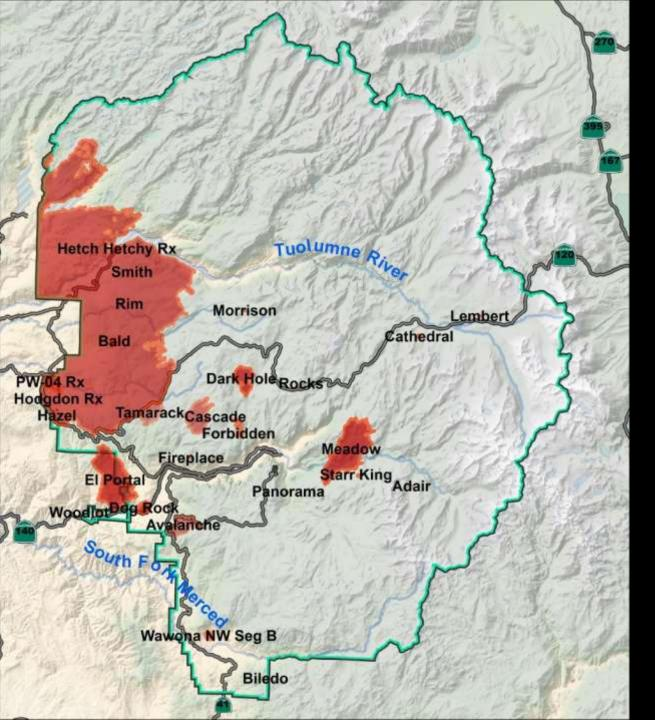
#### Recent Fire History: 2011



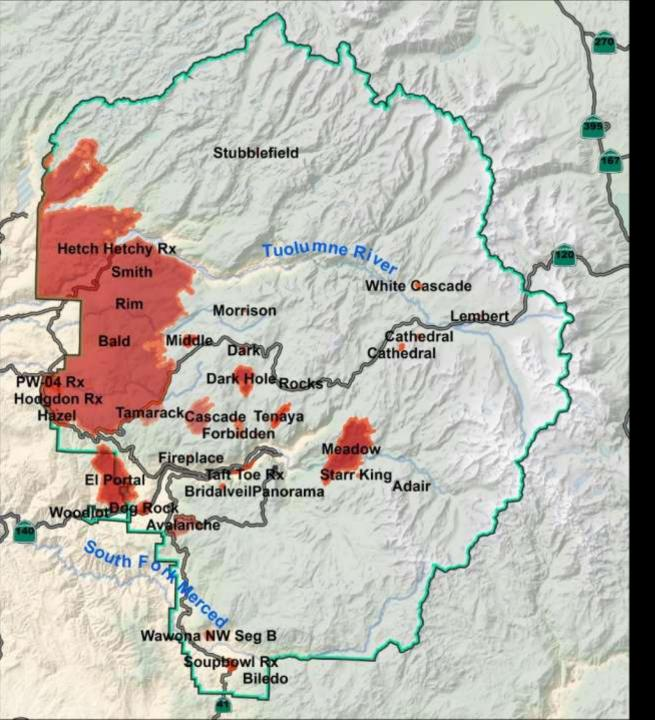




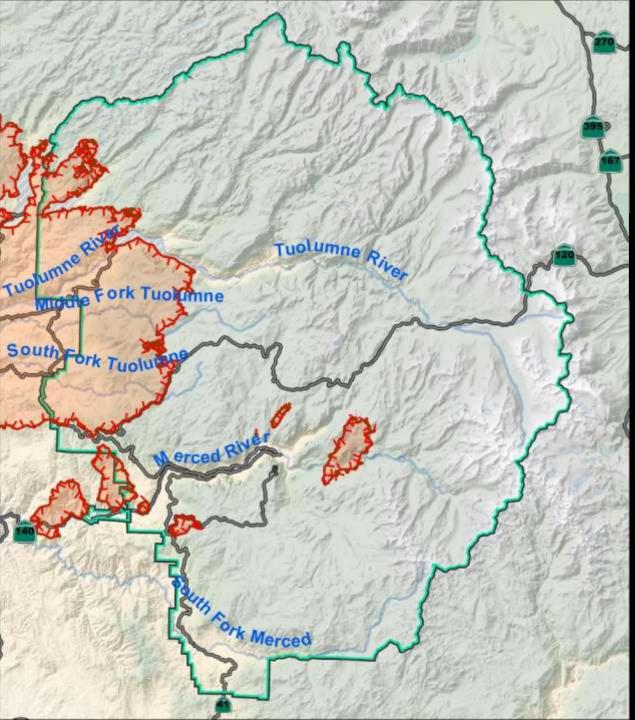






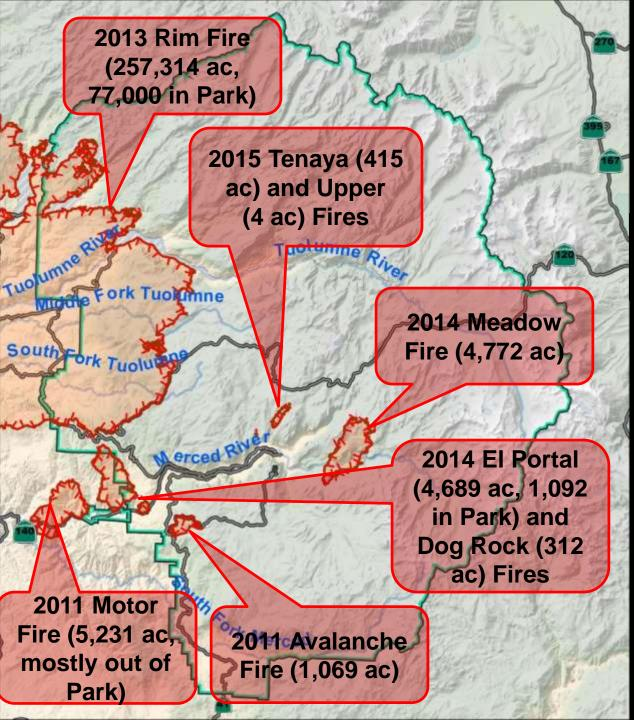






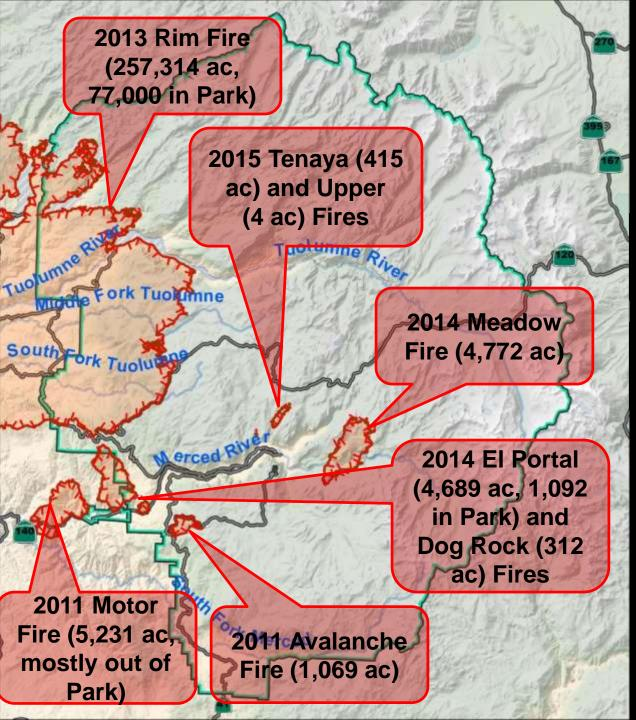


Burned Area Rehabilitation (BAR)





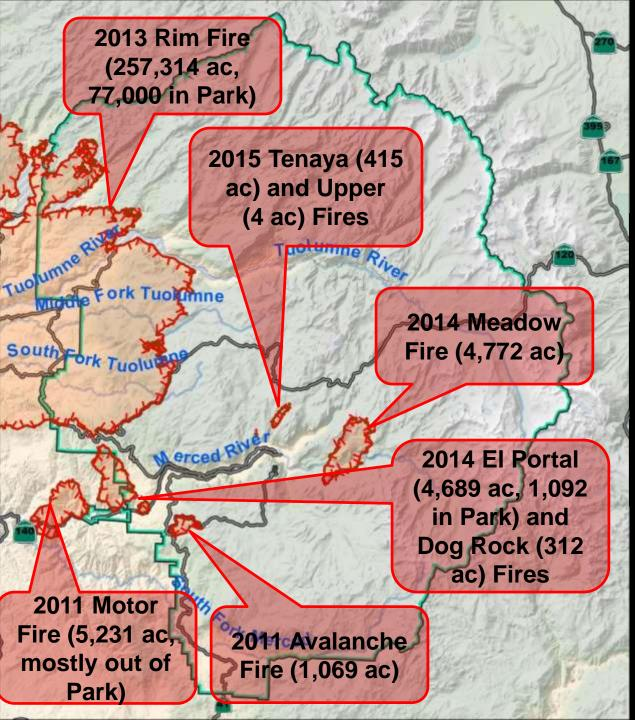
Burned Area Rehabilitation (BAR)





Burned Area Rehabilitation (BAR)

Considerations:Elevation

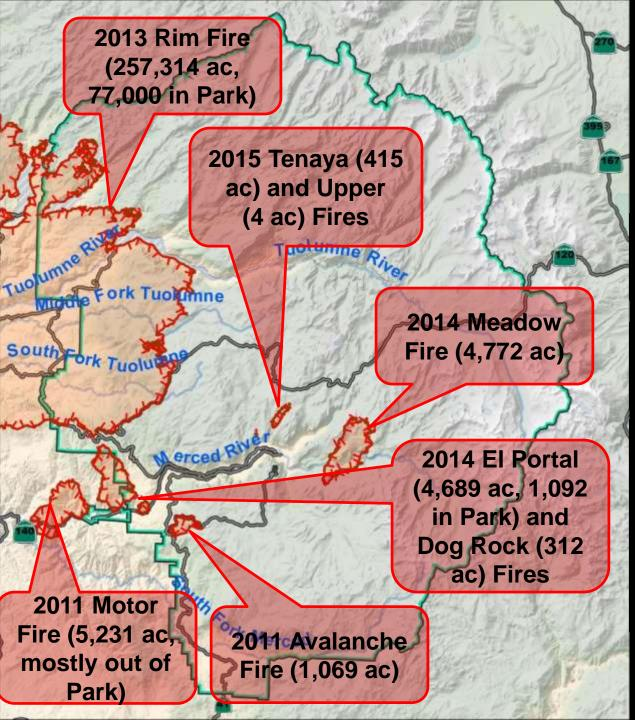




Burned Area Rehabilitation (BAR)

**Considerations:** 

- Elevation
- Proximity to known infestations

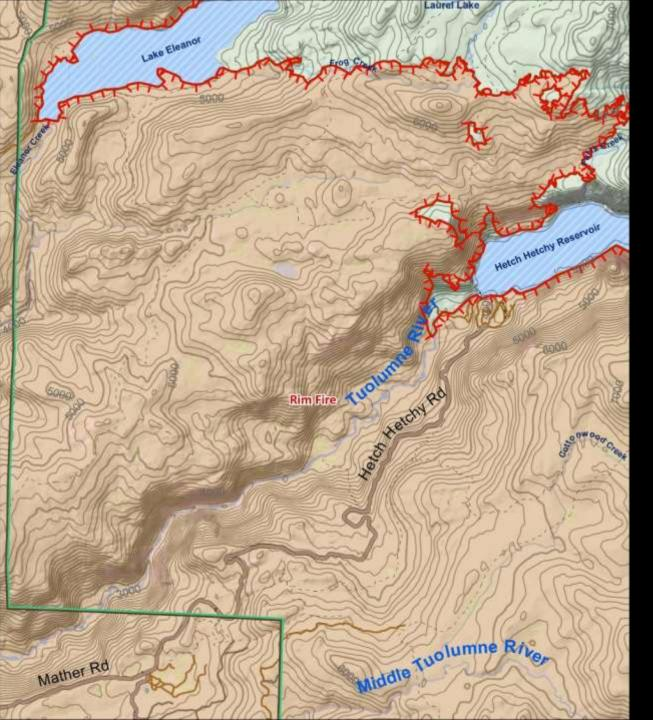




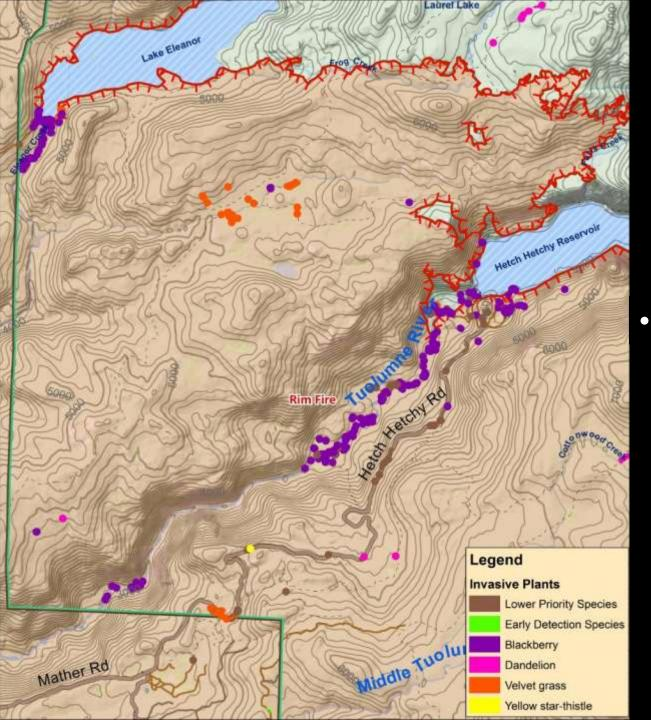
Burned Area Rehabilitation (BAR)

**Considerations:** 

- Elevation
- Proximity to known infestations
- Level of fire suppression response

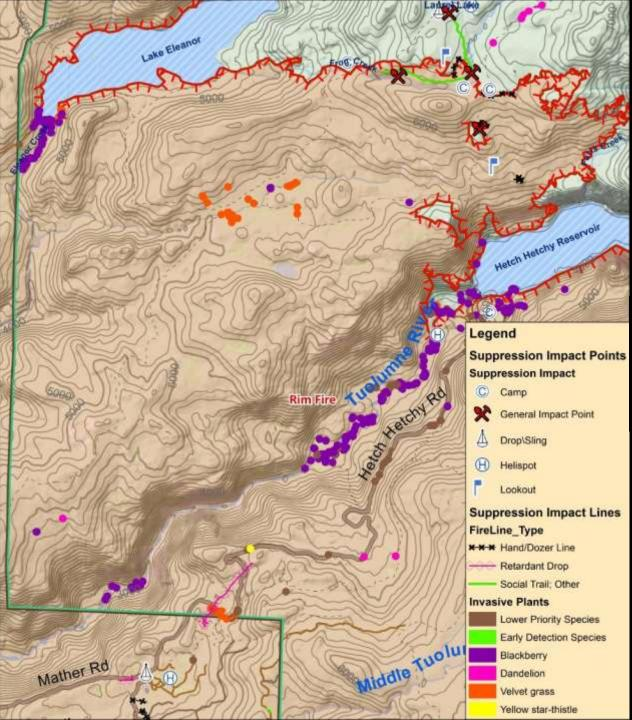








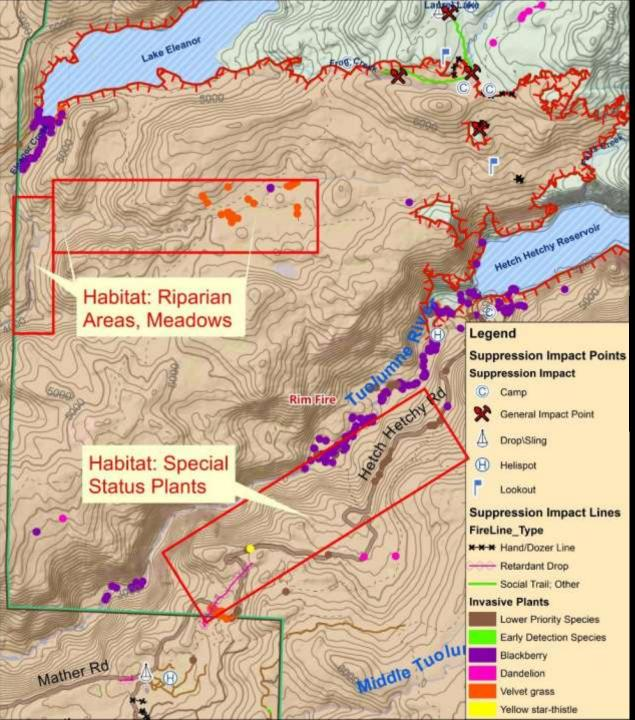
#### **Known Infestations**





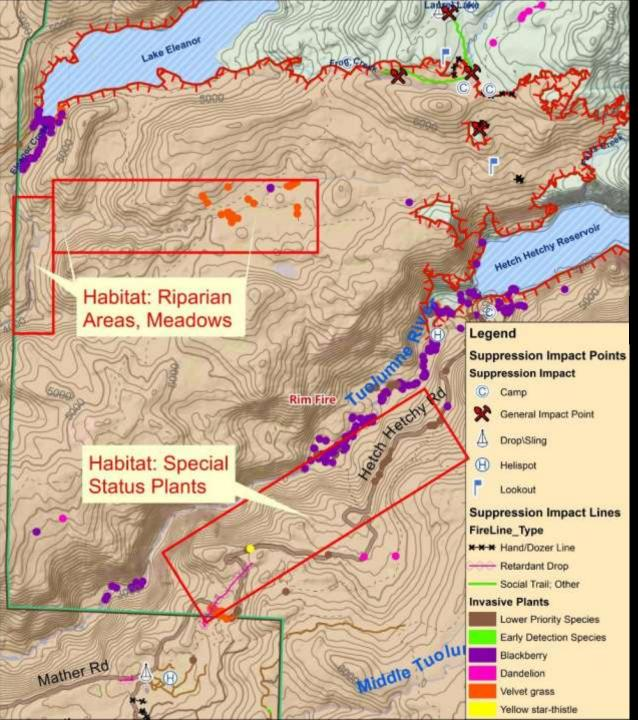
- Known Infestations
  - Fire Suppression Impacts

igodol





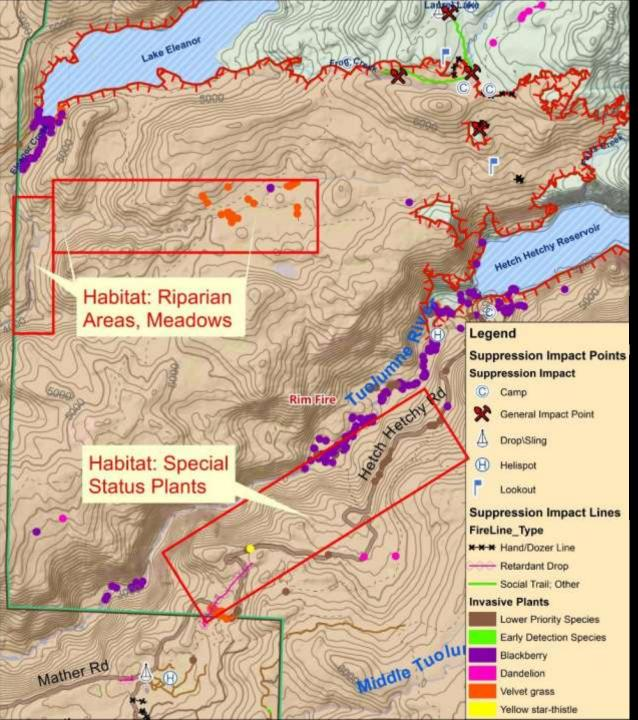
- Known Infestations
- Fire Suppression Impacts
- Suitable Habitat





### Methods: Data Collection

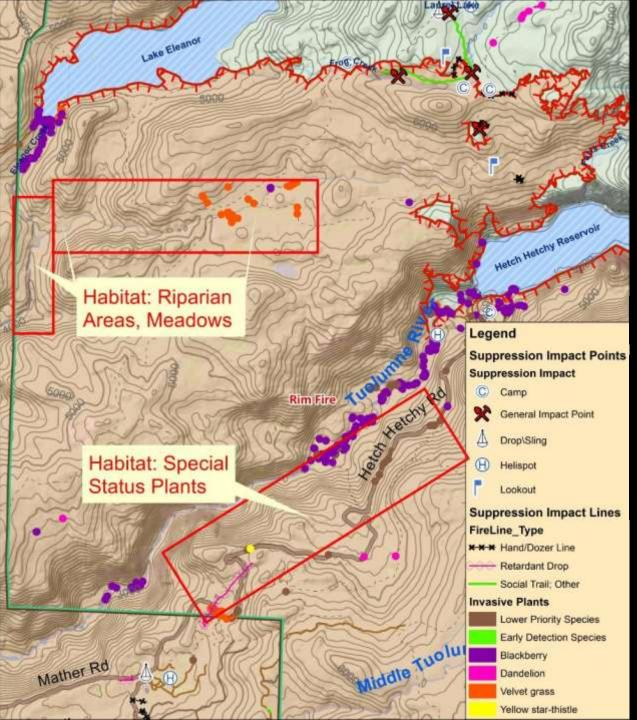
Track survey area





#### Methods: Data Collection

- Track survey area
- Update individual populations and allow tracking over time





#### Methods: Data Collection

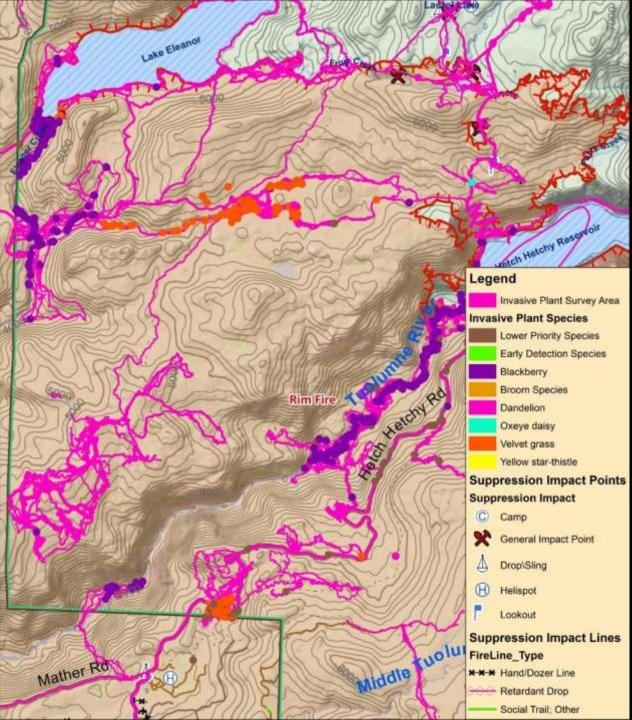
- Track survey area
- Update individual populations and allow tracking over time
- Prioritize species, data value, and treatment





### Rim Fire Results:

#### Surveys: 5,290 acres



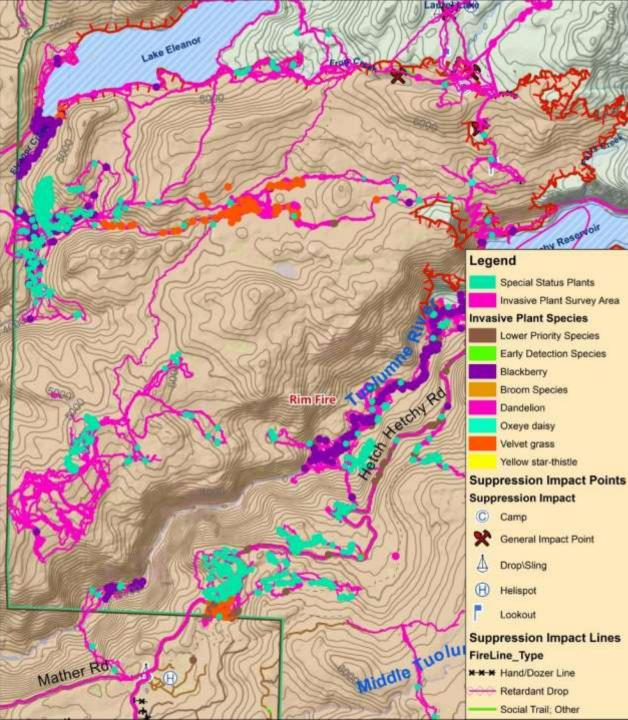
#### A NATIONAL PARVET

### Rim Fire Results:

Surveys: 5,290 acres

#### Invasives:

- Gross Infested Acres Mapped: 338
- Gross Infested Acres Treated: 200





## Rim Fire Results:

Surveys: 5,290 acres

#### Invasives:

- Gross Infested Acres Mapped: 338
- Gross Infested Acres Treated: 200
   Special Status Plants (all fires):
  - Species: 32
- Acres: 253









 First documented occurrence of medusahead at park helibase and early detection of goat grass along a major road



- First documented occurrence of medusahead at park helibase and early detection of goat grass along a major road
- Disjunct populations of yellow star thistle, Portuguese broom, Italian thistle at Hetch Hetchy, and oxeye daisy in Wilderness



- First documented occurrence of medusahead at park helibase and early detection of goat grass along a major road
- Disjunct populations of yellow star thistle, Portuguese broom, Italian thistle at Hetch Hetchy, and oxeye daisy in Wilderness
- Discovered and treated large area of Himalayan blackberry in Wilderness ~18 acres



- First documented occurrence of medusahead at park helibase and early detection of goat grass along a major road
- Disjunct populations of yellow star thistle, Portuguese broom, Italian thistle at Hetch Hetchy, and oxeye daisy in Wilderness
- Discovered and treated large area of Himalayan blackberry in Wilderness ~18 acres
- Discovered and began major campaign to treat velvet grass in front country and Wilderness ~48 acres



 California Native Plant Society (CNPS) Ranked 1B.2



- California Native Plant Society (CNPS) Ranked 1B.2
- Endemic to Mariposa and Tuolumne Counties



- California Native Plant Society (CNPS) Ranked 1B.2
- Endemic to Mariposa and Tuolumne Counties



- California Native Plant Society (CNPS) Ranked 1B.2
- Endemic to Mariposa and Tuolumne Counties
- 25 additional acres discovered in burned areas, a 24% increase in known area for this species in the park



 California Native Plant Society (CNPS) Ranked 1B.2

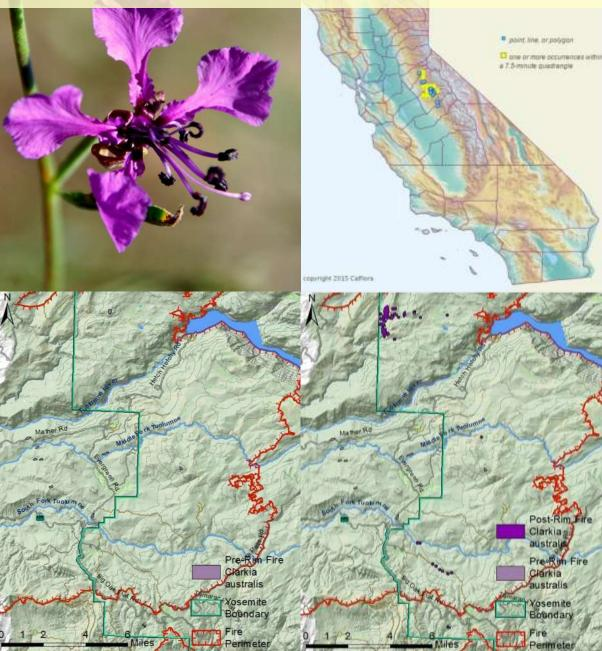


- California Native Plant Society (CNPS) Ranked 1B.2
- Endemic to Mariposa and Tuolumne Counties





- California Native Plant Society (CNPS) Ranked 1B.2
- Endemic to Mariposa and Tuolumne Counties



- California Native Plant Society (CNPS) Ranked 1B.2
- Endemic to Mariposa and Tuolumne Counties
- 118 additional acres discovered in burned areas, a 1,475% increase in known area for this species in the park









 Invasives occupy the same post-fire ecological niche as native fire followers





- Invasives occupy the same post-fire ecological niche as native fire followers
  - They displace natives at a critical moment of recovery





- Invasives occupy the same post-fire
  ecological niche as
  native fire followers
- They displace natives at a critical moment of recovery
- Fire suppression may result in loss of dormant seed viability and local extirpation





- Invasives occupy the same post-fire
  ecological niche as
  native fire followers
- They displace natives at a critical moment of recovery
- Fire suppression may result in loss of dormant seed viability and local extirpation
- Dormant populations are vulnerable to disturbance

# Thank You!

